













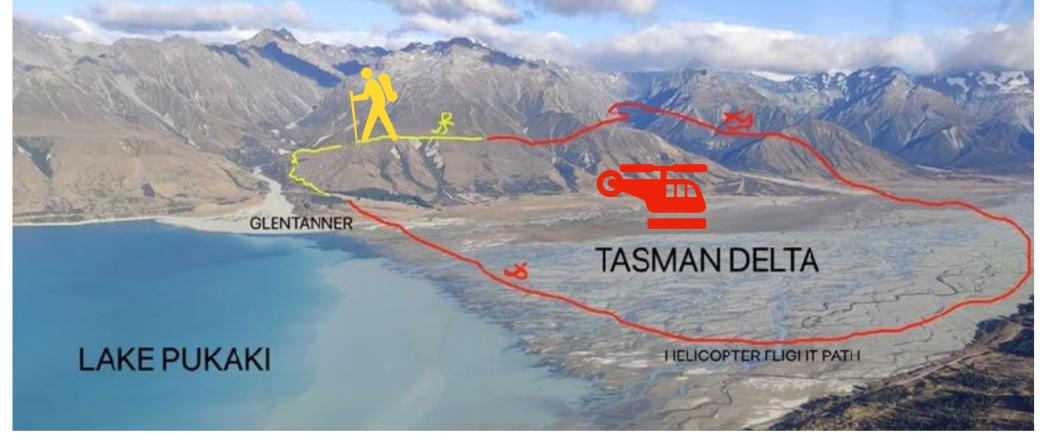






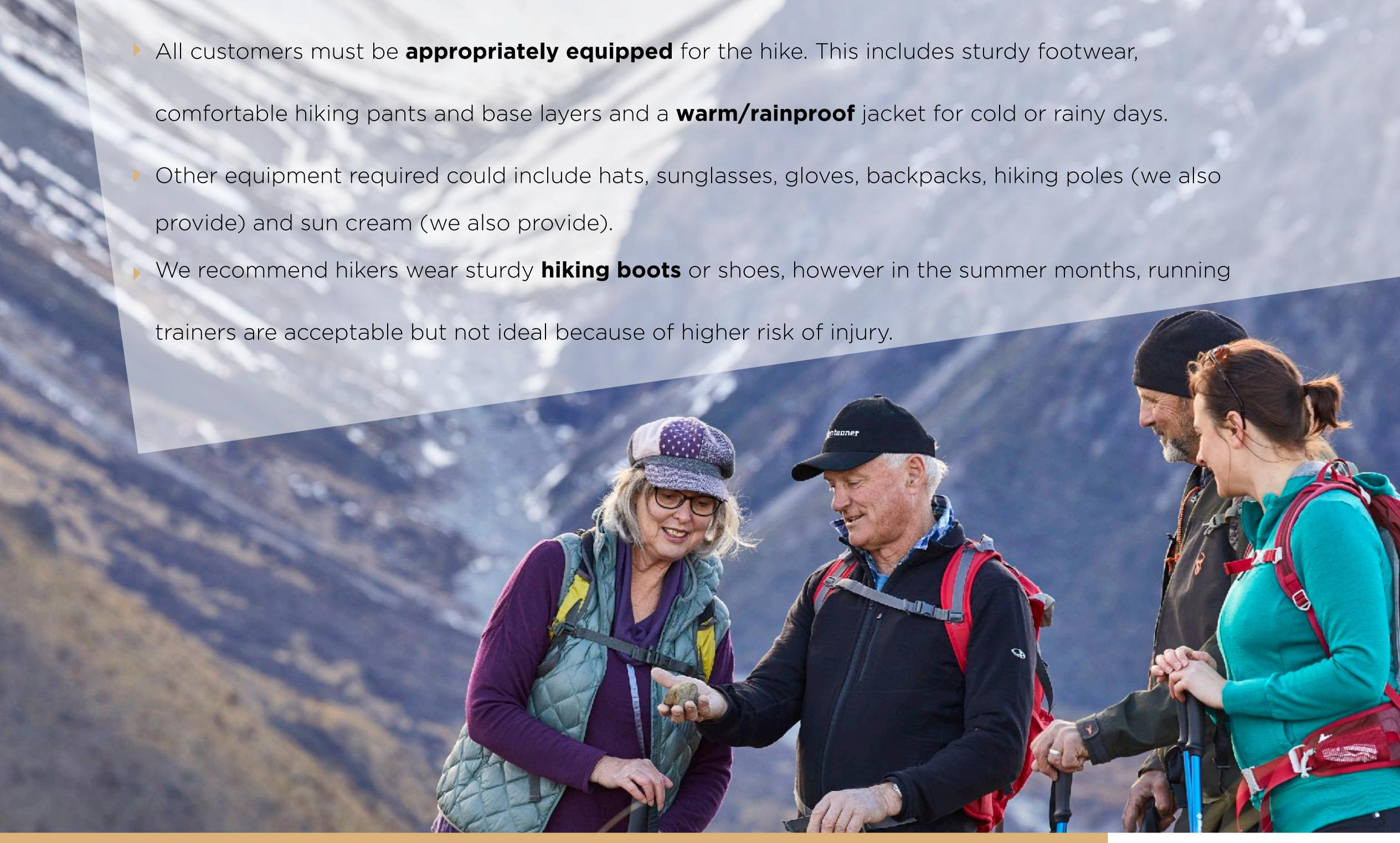
- PART 1: An 8 minute scenic helicopter flight departing from Glentanner base.
- PART 2: Helicopter lands on the top of the mountain ridge this is the start of the hike. Time to admire Aoraki Mt Cook and take amazing photos!
- PART 3: Hikers will walk over two hours along an undulating farm 4x4 track, stopping at viewpoints where their guide will explain the history and current operations of Glentanner Station, point out key landmarks such as Aoraki Mount Cook, Tasman Glacier and Lake Pukaki, and talk about the local flora and fauna. After a couple of kilometres of flat track high up we start our descent and arrive at historic huts.
- PART 4: Historic Field Station Take time to view the exhibition and learn about the relationship between the farmer + the scientist the perfect place for a morning or afternoon tea break, kindly provided by your hosts.
- PART 5: From the hut visit the Pou and then enjoy a beautiful 45 minute walk past different types of native plants and wildlife downhill and back to the Glentanner Park reception building.



















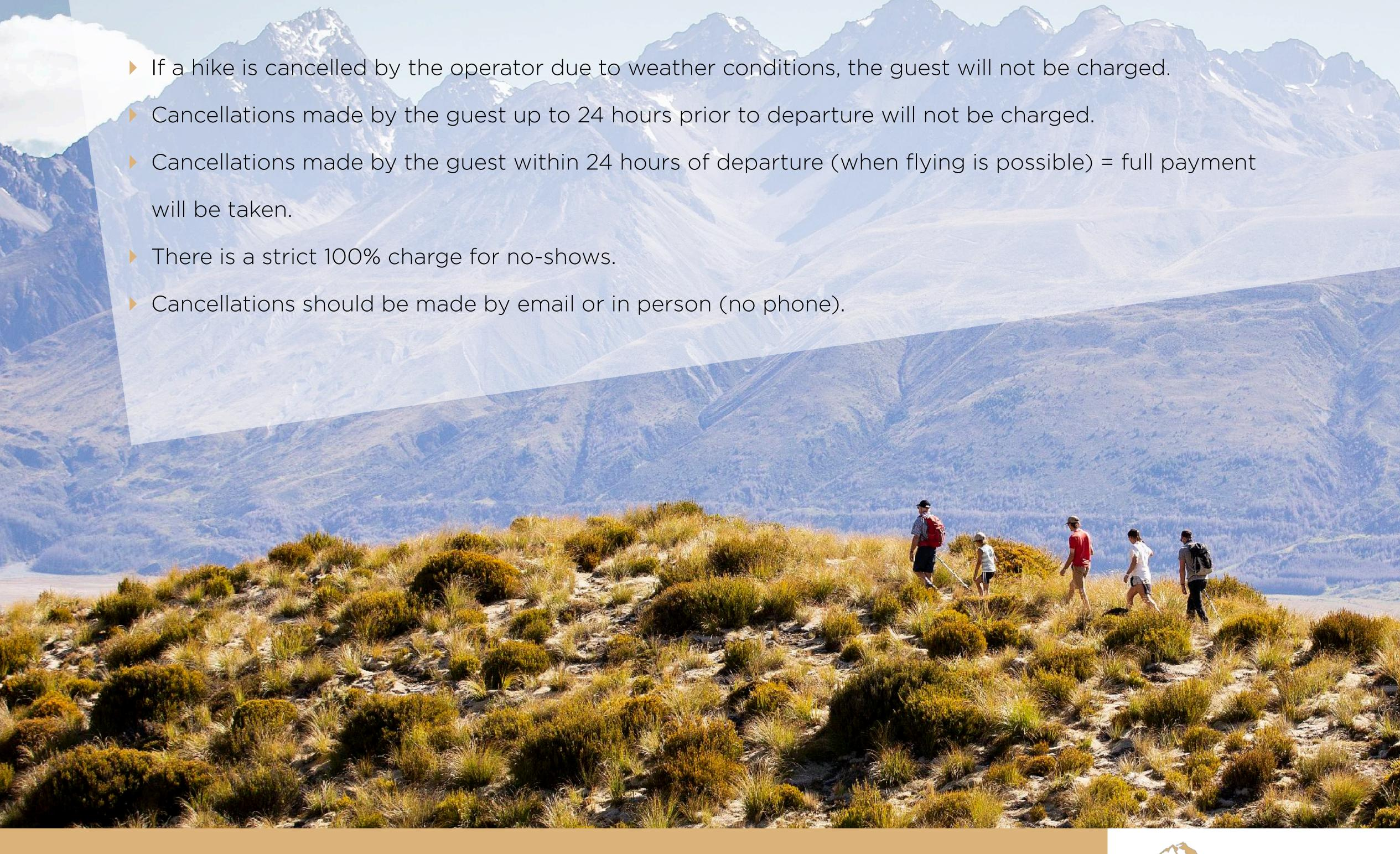














## **Helen Ivey**

Glentanner General Manager/Owner +64 27 200 0353 helen@glentanner.co.nz

www.glentanner.co.nz

## **Glentanner Park Bank Account Details:**

Name: Glentanner Park (Mount Cook) Ltd

Bank: Rabobank Branch: Timaru

Swiftcode RABONZ2W

Account number: 03 1353 0266933 000

## **Brian Bezalel**

Heli Hike Operations Manager/Guide brian@glentanner.co.nz www.glentanner.co.nz

## **Glentanner Park**

3388 State Highway 80 Aoraki Mount Cook Canterbury New Zealand 7946



